1 Monografije CPA

SCRIPTA IN HONOREM BOJAN DJURIĆ

uredniki / Editors: Branka Migotti, Phil Mason, Barbara Nadbath, Tadeja Mulh tehnična urednica / technical editor: Vanja Celin oblikovanje in prelom / design and typeset: Nives Spudić



Monografije CPA 1 Scripta in honorem Bojan Djurić

izdajatelj/issued by Zavod za varstvo kulturne dediščine Slovenije Metelkova 6, SI-1000 Ljubljana http://www.zvkds.si

uredniški odbor/editorial board

dr. Špela Karo, članica / member

Barbara Nadbath, glavna urednica / editor in chief Tadeja Mulh, odgovorna urednica / associate editor Maja Jerala, tehnična urednica / technical editor dr. Bojan Djurić, član / member dr. Matija Črešnar, član / member

lektoriranje / proof-reading
angleščina / english – Phil Mason, Branka Migotti
slovenščina / slovenian – Gabrijela Lavrinc
hrvaščina / croatian – Branka Migotti
srbščina / serbian – Branka Migotti

CIP - Kataložni zapis o publikaciji Narodna in univerzitetna knjižnica, Ljubljana

902(497.4):929Djurić B.(082) 903/904(497.4)(082)

SCRIPTA in honorem Bojan Djurić / uredniki, editors Branka Migotti ... [et al.]. - Ljubljana : Zavod za varstvo kulturne dediščine Slovenije, 2012. - (Monografije CPA; 1)

ISBN 978-961-6420-88-4 1. Migotti, Branka 261356544 oblikovanje in prelom/design and typeset by Nives Spudić

tisk/printed by Littera Picta, d.o.o.

fotografija na naslovnici / cover photograph by Matjaž Zupanc, Zavod za gradbeništvo Slovenije

naklada/printrun 400

Vse edicije zbirke Monografije CPA so brezplačne. / All copies of CPA monograph series are free of charge.

© 2012 Zavod za varstvo kulturne dediščine Slovenije Vse pravice pridržane. / All rights reserved.

Tisk je podprla družba PJP, d.o.o. / Print sponsored by PJP, d.o.o.

Vsebina

Contents

17 Bibliografija

Bibliography

Manca Vinazza

33 Odstiranje prostora in zgodovine

Revealing Space and History

Mitja Guštin

The "German School" and its influence on the national archaeologies of the Western Balkans

"Nemška šola" in njen vpliv na nacionalne arheologije zahodnega Balkana Predrag Novaković

Od črk na papirju do prezentacije arheoloških ostalin. Konservatorski postopki za ohranitev arheoloških ostalin na mestu odkritja na primeru Celja

From letters on paper to the presentation of archaeological remains. Conservation approaches to the on-site preservation of archaeological remains: the case of Celje Danijela Brišnik

93 Genius loci ali Žabji grad in kulturna krajina Ljubljanskega barja

Genius loci or Žabji grad and the cultural landscape of Ljubljansko barje Barbara Nadbath, Gašper Rutar

101 Podvrtano arheološko najdišče Bobovo pri Ponikvi

Horizontal drilling under the Bobovo pri Ponikvi archaeological site Maja Bricelj

111 Arheologija kot neizčrpen vir znanja o preteklosti in sedanjosti

Archaeology as an inexhaustible source of knowledge about the Past and the Present Verena Perko

123 Čebelice: življenjska zgodba nekega mozaika

The Bees: the life story of a certain mosaic Bernarda Županek

133 Bronastodobna enoročajna skodelica na nogi iz Podsmreke pri Višnji Gori

A Bronze Age Single-handled Footed Cup from Podsmreka near Višnja Gora Ida Murgelj

143 Sites in the Landscape or the Landscape as Site

Najdišča v pokrajini ali pokrajina kot najdišče Phil Mason

159 Nekaj novosti o mlajši železni dobi v severovzhodni Sloveniji

Some New Data on the Late Iron Age in North-eastern Slovenia Matija Črešnar

169 Sfinga v situlski umetnosti ob severnem Jadranu in njegovem zaledju

The sphinx in Situla Art in the northern Adriatic region and its hinterland Biba Teržan

197 Mensa ponderaria from Emona

Mensa ponderaria iz Emone Andrej Gaspari, Matjaž Novšak

205 Ančnikovo gradišče – nekaj novosti o naselbinski podobi

Ančnikovo gradišče – New Insights into the Form of the Settlement Mira Strmčnik Gulič

215 Raziskave antičnih ostankov na najdišču Groblje (Log pri Sevnici)

Archaeological research on the Roman site of Groblje (Log near Sevnica) Gašper Rutar, Mateja Ravnik

231 Pogled na Petovionsko arhitekturo – Gubčeva ulica, Ptuj

An overview of the architecture of Poetovio – Gubčeva ulica, Ptuj Mojca Vomer Gojkovič

249 The Topography of Finds of Marble Sculptures in Sirmium

Topografija najdb marmornih skulptur v Sirmiju Ivana Popović

265 Perirrhanteria stands from Krševica

Kamniti bazi oltarjev *Perirrhanteria* iz Krševice Petar Popović

271 Dragonera South, The Planimetry of the Villa Maritima

Dragonera Jug, načrt vile maritime Alka Starac

Prilog proučavanju pitosa/dolija s otoka Visa, Biševa, Sveca i Palagruže

A contribution to the study of Pithoi/Dolia from the Islands of Vis, Biševo, Svetac and Palagruža Branko Kirigin

305 Votivna ploča iz Čortanovaca (Srem)

A votive relief from Čortanovci (Srem) Velika Dautova Ruševljan

313 Vrhniški skarabej

The Vrhnika Scarab Mija Topličanec, Jožica Hrustel

319 Hot, cold or mixed? A Roman mixer tap from Hoogeloon (The Netherlands)

Vroče, mrzlo ali toplo? Rimska vodovodna pipa iz Hoogeloona (Nizozemska) P. A. C. Schut

329 Čaša za posebne priložnosti. Odlomka čaše bogov iz Celeje

A beaker for special occasions. Two fragments of a mythological beaker from Celeia Irena Lazar

337 Pasna garnitura VTERE FELIX iz severne emonske nekropole

The $VTERE\ FELIX$ belt accourrements from the Northern Cemetery of Emona Tadeja Mulh

345 Gema z Ančnikovega gradišča in drugih poznoantičnih naselbin na območju Slovenije

The Gem from Ančnikovo gradišče and other Late Antique Fortified Hill-top Settlements in Slovenia

Aleksandra Nestorović

351 Sidrasti fibuli iz zakladne najdbe Drnovo 2

Two anchor-shaped fibulae from the Drnovo 2 hoard Gojko Tica

Upodobljena oblačila na rimskih nagrobnih spomenikih iz območja mest Petovione in Celeje ter njunih agrov

Depictions of Costume on Roman Funerary Monuments from the Area of the Towns and Territories of Poetovio and Celeia Metka Šajn

387 Rimski nadgrobni reljef iz Križovljana u sjeverozapadnoj Hrvatskoj

The Roman funerary relief from Križovljan in North-western Croatia Branka Migotti

399 Eastern Alpine marble and its use for the Roman capitals from Sirmium

Vzhodnoalpski marmor in njegova uporaba za rimske kapitele iz Sirmija Andreja Maver

411 Die Werkstatt des Meisters von Celeia

Delavnica mojstra iz Celeje Erwin Pochmarski

421 Akroteriji sarkofaga Valerija Dinensa iz Salone

The Acroteria on the Sarcophagus of Valerius Dinens from Salona Nenad Cambi

427 Ein ungewöhnlicher Sarkophag aus der Nähe von Dokimeion

Nenavaden sarkofag iz okolice Dokimejona Guntram Koch

435 Zur Darstellung der Hasen in Oberitalien und in den östlich angrenzenden Provinzen

Upodobitve zajca v zgornji Italiji in njenih vzhodnih mejnih provincah Monika Verzár

447 Herkulovo svetišče v Celju: pregled raziskav in prezentacije

The Temple of Hercules in Celje: an overview of the excavations and presentation Maja Jerala

Perirrhanteria stands from Krševica

Kamniti bazi oltarjev Perirrhanteria iz Krševice

Petar Popović

Abstract: The stone stands from a settlement of the 4th century BC and first decades of the 3rd century BC were discovered at the site of Kale-Krševica in south-eastern Serbia. The other finds permit the conclusion that they were the lower segments of ritual objects – altars, *perirrhanterion*.

Key words: Kale-Krševica, urban settlement, cult, *perirrhanteria* stands, 4th–3rd centuries BC

Izvleček: Na najdišču Kale-Krševica v jugovzhodni Srbji sta bili v naselbini, ki sodi v 4. in prva desetletja 3. stoletja pr. n. š., odkriti kamniti bazi, ki ju avtor interpretira kot baze ritualnih oltarjev, *perirrhanterion*.

Ključne besede: Kale-Krševica, urbana naselbina, kult, perirrhanteria, 4.–3. stol. pr. n. š.

During the course of archaeological excavations of the large complex in the lower part of the site of Kale-Krševica in 2006 two stone columns of considerable size were found lying next to each other in association with other finds in the lower part of the large excavated area (Fig. 1). The continuation of the

excavations revealed that these are almost completely preserved high stands, which supported water basins. They were called *louterion* (λουτήριον), or *perirrhanterion* (περιροαντήριον), depending on either a profane or sacred function. They were made in one piece (usually of baked clay) or in segments (as are the examples



Figure 1 Structures in the lower part of the site – "hydrotechnical complex" (2006).

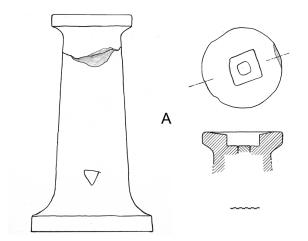


Figure 2 Stand A.

under discussion). They were characteristic of Greek regions or areas under Greek influence (Iozzo 1981, 143–145; Radić 1988, 36–37).

Both of the examples from Krševica are made of a light beige-cream coloured conglomerate and differ slightly in size and some details.

Stand A (Fig. 2)

Kale-Krševica, suburbium, trench E, profile II-III/06 (,,hydrotechnical complex")

Height 0.755 m, base diameter 0.428 m, rim diameter 0.28 m. An approximately square recess (0.102 × 0.096 m, 0.038 m in depth) was carved in the place intended for the basin. A hole with the remains of a stone wedge (0.04 m in width), probably the last remnant of the receptacle, was recorded in the centre. A triangular piece of grey stone was found near the stand base, carefully inlaid at the point where the stand had been damaged.

Stand B (Fig. 3)

Kale-Krševica, suburbium, trench E, profile II-III/06 ("hydrotechnical complex")

Height 0.64 m, base diameter 0.412 m, rim diameter 0.24 m. The circular recess for the attachment of the receptacle has a diameter of 0.126 m and is 0.024–0.034 m in depth.

Observation suggests that both basins were substantial in weight, and were made of stone. According to the stand height they could have been up to 1 m in diameter.

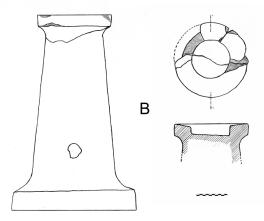


Figure 3 Stand B.

Therefore, there was no dilemma in the selection of the topic for this paper, dedicated to our colleague and friend Bojan Djurić. Thus, we have chosen for this occasion the largest of the most beautiful stone objects, which have been discovered in Krševica. Objects of this kind would not perhaps draw special attention, if it were not for the fact that this find was encountered within a settlement dating from the 4th century BC and first decades of the 3rd century BC, situated in the heart of the Balkans far from the Greek regions (Fig. 4). The most recent excavations indicate that this settlement consisted of the acropolis and suburbium, which were surrounded by a rampart and covered an area of circa 5 ha. The rampart, buildings, walls and various structures were discovered within an area of over 500 m² at the lower part of the site and were merely part of a much larger complex with urban structures extending along the

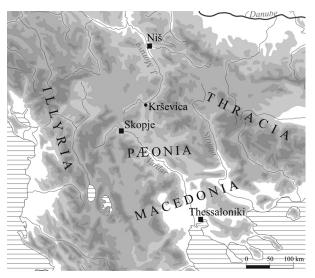


Figure 4 Location of the site of Krševica.



Figure 5 Second horizon with structures and stands in situ (2006).

Krševica river. Although the settlement existed for just over a hundred years, quite specific conditions and circumstances led to intensive building activities and a change in the initial concept and basic appearance of this part of the settlement. These were the result of drastic hydrological changes and rising ground water level, which endangered the structures close to the river. The modern situation has not changed with most of the site being under water for much of the year. Archaeological excavations are possible only if the pumps are in continuous operation. This situation resulted in three building horizons as the outcome of the successive filling and leveling of earlier structures. The entire central area is occupied by an ashlar faced stone platform (circa 5 m in width and over 2 m height). Two walls of large stone blocks ran in divergent directions up the slope (Fig. 1). It is assumed that they regulated water flow and protected the settlement on the slope from excessive rainfall. In this way the area was divided into a southern and northern zone, whilst the rampart that protected the settlement towards the river extended in the east. A completely preserved vaulted structure (most probably a reservoir) was discovered in the southern zone in the previous year, whilst excavation in the northern zone revealed many postholes cut into the subsoil, sections of wall, remains of ovens and other features, dating from the earliest horizon. As a result of the change in the water level this part of the complex had been covered with soil to a depth of up to one metre. The second horizon with ovens



Figure 6 Stands in situ (2006).

and remains of various features, including the above mentioned stands, was established on top of this. The summary account of the stratigraphic data of this section of the site concludes with the third and final horizon, that is represented by a building with two rooms, which was built against the northern face of the platform after the leveling of the previous horizon (*Fig. 5* and *1*; Popović 2005; *id.* 2006, 525; *id.* 2009a; *id.* 2009b).

It is difficult to say anything more precise about the second horizon, which we are interested in at this moment. The only recorded remains are those of the wall of a rectangular structure. Regular rows of postholes that could be part of a structure that was built of light material were found beside this wall (Fig. 5). The two stands were found lying next to each other within the structure and parallel to the single row of stones. They were carefully arranged and secured with pieces of stone (Fig. 6). Traces of burning have been noted in many places with broad traces, possibly fragments of burnt timber beams, next to the stands. Fragments of bricks were found under and around the stands, whilst a large quantity of potsherds, many of them from fine wares, were scattered over a large area.

Both stands had been deposited in a safe place for use on a later occasion, but it is obvious that the upper parts, the water basins, are missing. The fragments of these massive objects would have been easily recognized, but not a single piece that could be identified with certainty as a fragment of a stone basin has been recorded within the entire area. The preserved basins could have been transferred to some more suitable place, but it still remains unclear as to why the stands had been left behind. In view of this, the question may be raised as to whether corresponding stone receptacles existed on the site at this given moment. The two stands were made of conglomerate that was not identified in this area and the basins should have been made of a non-porous higher quality stone. These objects of distinct purpose were usually produced by specialist workshops, such as those in Corinth or Athens (Iozzo 1987; id. 1989; Sparkes, Talcott 1970, 219). Therefore, we assume that these examples arrived from Greece together with coins, amphorae or tableware from the Attic and north Aegean workshops (Popović 2007a; id. 2007b). If there were any interruptions in the procurement chain, then stands without basins would not serve any purpose and the settlement would have remained without the altars. These are just a few of possible solutions and there is an analogous example that could be considered, which was discovered during excavations at the site of Vardarski Rid (ancient Gortynia) in the Former Yugoslav Republic of Macedonia. The structure known as the "House with a Sanctuary" contained a marble stand of high quality manufacture. It also had a square recess at the place intended for the basin like the one on the example from Krševica (Mitrevski 2005, 81–83, Fig. 79).

These objects, regardless of their various functions, for washing and bathing, or libations and other rituals, could only have been distinguished according to the archaeological context (Fig. 7). The stands from the lower part of the site were found in a layer, which contained a large quantity of local and imported pottery, as well as animal bones. Much of this pottery was fine tableware, which was scattered over a large area. As a result the conservators required a considerable amount of time to reconstruct a few complete vessels out of the very small sherds. This work is not yet complete and mention can only be made at this moment of just two groups of interesting examples, which may be associated with the context of this find. The concentration of fine tableware in



Figure 7 Loutorion. Image on an Athenian red figure cup (after Oakley 1992, Pl. 46.2).

this section of the complex was obviously not accidental and such vessels for preparing and serving wine could only have been used on special occasions, emulating the *symposia*, cult rites or rituals.

The first group consists of two fragmented thin-walled vessels of almost identical shape, bowl-shaped cups or *Kantharoi*. They are 7.4 cm and 7.2 cm in height, the bases of both are 4 cm in diameter. They are reddish in colour on the exterior and have nuances of an olive colour on the interior. The shapes are dated to the end of 4th and the beginning of the 3rd centuries BC (Sparkes, Talcott 1970, Fig. 7, no. 690; Rotroff 1997, 92, Fig. 11.131).

The second group comprises two black-glazed phialai, which differ in just a few details. One has a ribbed lower wall with a diameter of 16 cm and a height of 5 cm (Popović 2006, Fig. 8.6; id. 2007b, Fig. 5.3). The second is undecorated with a diameter of 15.2 cm and a height of 4.4 cm. The phialai were wine vessels that were usually used for pouring libations to the gods in religious rites, but were also used on other occasions, including various ceremonies and symposia (Sparkes, Talcott 1970, 105; Clark et al. 2002, 127). Such pottery vessels are rare, but similar forms in metal have been encountered from Greece to Romania (Θεμελησ, Τουρατσγλου 1997, 66; Popescu 1997, 186, 198). There were no less than 109 phialai among many other silver vessels dating to the 4th century BC in the well-known Rogozen treasure from northwestern Bulgaria (Маразов 1996, 9-57).



Figure 8 The two Kantharos cups.

These two examples from Krševica alone might not be considered as strong evidence for the purpose of the stone stands (as altars parts). However there are other finds, which more convincingly bear witness to cult and ritual activity in this section of the site. Deer antlers sacrificed and dedicated to a hunting cult have been discovered near the slope not far from the stands. A boukranion, the head of an aurochs (bos primigenius) was found in the southern section of the site, next to the vaulted of the building. Finally, in addition to other objects, many animal skeletons were found in the process of emptying this large structure. After analysis it became clear that ten horses and twenty dogs had been sacrificed and thrown into the abandoned building (Popović 2009b; id. 2009c). The various structures of cult purpose within such a restricted area are eloquent testament to the inhab-



Figure 9 The two black-glazed Phialai.

itants of this so far anonymous settlement, which maintained close contacts with the Aegean throughout its entire existence. It seems that they were ill favoured by destiny and they made tremendous efforts in their struggle with the rising water in an attempt to preserve the vital riverside sections of the settlement. Thus, their desire to gain the favour of the gods is more than understandable. There was always room for a variety of cults and rituals and also for two sacrificial altars, the *perirrhanteria*.

Illustrations: Nebojša Borić, Nenad Lazarević, Slobodan Tripković, Aca Đorđević, Petar Popović. Conservators: Zvezdana Popović, Maja Živković.

Povzetek

Med izkopavanji leta 2006 na najdišču Kale-Krševica sta bila med drugim odkrita tudi dva popolnoma ohranjena kamnita podstavka. Predstavljata spodnji del oltarjev na visoki nogi, ki so imeli širok in plitev recipient. Ti predmeti so bili glede na namen, posvetni ali sakralni, imenovani *lauterion* (λουτήριον) ali *perirrhanterion* (περιρραντήριον). Značilni so za grški prostor ali območja pod grškim vplivom. Izdealni so bili iz keramike iz enega ali več delov. Obravnavana primerka sta večdelna. Predmet te vrste morda ne bi pritegnil posebne pozornosti, če ne bi šlo za odkritje znotraj naselbine iz 4. in prvih desetletji 3. stol. pr. n. š. iz osrčja Balkana, daleč od območja, ki je imelo tesne vezi z Egejo. Rezultati zadnjih raziskav kažejo, da je naselbino sestavljala akropola s predmestjem. Celotno območje naselbine, ki obsega okoli 5 ha, pa je bilo obdano z obzidjem. Raziskani predeli z obzidjem in s stavbami ter različni objekti predstavljajo le del veliko večjega kompleksa z urbanimi strukturami, ki se je raztezalo vzdolž reke Krševice. Zaradi hidroloških sprememb je bil ta del naselja ogrožen, problem naraščanja nivoja vode so takratni prebivalci reševali z zaporednim nasipavanjem in zasipavanjem starejših stavb, kar je bistveno spremenilo prvotno urbanistično podobo. Pojav različnih obredov in kultov, ki so dokumentirani na tem razmeroma omejenem in majhnem prostoru, lahko razumemo tudi kot odogovor na nove hidrološke razmere.

Bibliography

CLARK, A. J., M. ELSTON and M. L. HART 2002, *Understanding Greek vases*, Paul Getty museum. – Los Angeles. IOZZO, M. 1987, Corinthian Basins on High Stands. – *Hesperia* 56, 355–415.

IOZZO, M. 1985 [1989], Bacini corinzi su alte piede. – Annuario della Scuola archeologica di Atene e dalla Missione italiane in oriente XLVII, Atene, 7–61.

IOZZO, M. 1981, Louteria fitili in Calabria. – *Archeologia classica XXXIII*, Roma, 143–202.

OAKLEY, J. H. 1992, *The Walters Art Gallery, Baltimore, Maryland.* – Corpus Vasorum Antiqvorum (U.S.A. fasc. 28). MAPA3OB, И. 1996, *Porosenckomo сыкровище.* – София. MITREVSKI, D. 2005, *Vardarski Rid.* Vol I. – Skopje. POPESCU, G. A. (ed.) 1997. *I Daci.* – Electa, Milano. POPOVIĆ, P. 2005, Kale-Krševica: Investigations 2001–2004. Interim report. – *Zbornik Narodnog muzeja* XVIII-1, Beograd, 141–174.

POPOVIĆ, P. 2006, Central Balkans between the Greek and Celtic World: Case Study Kale-Krševica. – In: N. Tasić, C. Grozdanov (eds.), *Homage to Milutin Garašanin*, Beograd, 523–536.

POPOVIĆ, P. 2007a, Numismatic find of the 4th–3rd centuries BC from Kale at Krševica (southeastern Serbia). – *Arheološki vestnik* 58, 411–417.

POPOVIĆ, P. 2007b, Krševica et les contacts entre l'Egée et les centre des Balkans. – *Histria Antiqua* 15, Pula, 125–136.

POPOVIĆ, P. 2009a, Krševica: forty years after. – *Zbornik Narodnog muzeja XIX-1*, Beograd, 141–153.

POPOVIĆ, P. 2009b, Archaeological Finds from the Vaulted Building at Krševica. – *Starinar n.s.* LVIII/2008, Beograd, 95–106.

POPOVIĆ, P. 2009c, Sanctuaire, cult et rite à Krševica. – *Histria Antiqua* 18/2, Pula, 121–128.

RADIĆ, I. 1988, O nalazima antičkih brodskih žrtvenika u podmorju istočnog Jadrana. – *Vjesnik Arheološkog muzeja u Zagrebu* XXI, Zagreb, 35–56.

ROTROFF, I. S. 1997, The Athenian Agora XXIX, Hellenistic Pottery: Athenian and Imported Wheelmade Table Ware and Related Material. – Princeton.

SPARKES, B. A. and I. TALCOTT 1970, Black and Plain Pottery, The Athenian Agora XI. – Princeton.

ΘΕΜΕΛΗΣ, Π. and Ι. ΤΟΥΡΑΤΣΟΓΛΟΥ 1997, Οι Ταφοι του Δερβενίου. – Αθήνα.

dr. Petar Popović Arheološki institut Knez Mihailova 35/IV 11000 Beograd Srbija p.pop@yubc.net

* Rad je predan redakciji g. 2009.